

COMISIWN BRENHINOL HENEBION CYMRU


ROYAL COMMISSION ON THE ANCIENT AND HISTORICAL MONUMENTS OF WALES

CAN MLYNEDD O AROLYGU A CHOFNODI
ONE HUNDRED YEARS OF SURVEY AND RECORD

Sefydlwyd Comisiwn Brenhinol Henebion Cymru ar 10 Awst 1908. Bellach, mae'n Gorff a Noddir gan Lywodraeth y Cynulliad, a hwn yw'r sefydliad cenedlaethol sy'n gyfrifol am arolygu a chofnodi safleoedd, adeiladweithiau, tirweddau ac olion morol, archaeolegol a hanesyddol yng Nghymru.

Ei rôl bwysicaf yw curaduro Cofnod Henebion Cenedlaethol Cymru, sef yr archif awdurdodol o amgylchedd hanesyddol Cymru. Yn y Cofnod Henebion Cenedlaethol ceir adroddiadau a darluniadau sy'n ffrwyth prosiectau'r Comisiwn Brenhinol ynghyd â deunyddiau a roddwyd iddo gan ymchwilyr amatur a phroffesiynol, cyrff masnachol fel practisau pensaernïol, Cadw, Ymddiriedolaethau Archaeolegol Cymru a sefydliadau academiaidd. Ei gryfderau arbennig yw ei gasgliadau helaeth o awyrluniau a mapiau.

Mae'r arddangosfa hon yn darlunio rhai o raglenni cyfredol y Comisiwn Brenhinol o ran ymchwil ac estyn-allan.



The Royal Commission on the Ancient and Historical Monuments of Wales was established on 10 August 1908.

It is now an Assembly Government Sponsored Body and is the national organisation responsible for surveying and recording archaeological and historical sites, structures, landscapes and maritime remains in Wales.

Its most important role is the curatorship of the National Monuments Record of Wales, the authoritative archive of the historic environment of Wales. The National Monuments Record contains reports and illustrations from the Royal Commission's projects and materials donated by amateur and professional researchers, commercial bodies such as architectural practices, Cadw, the Welsh Archaeological Trusts and academic institutions. Particular strengths are its extensive collections of aerial photographs and maps.


This exhibition illustrates some of the Royal Commission's current research and outreach programmes.

COFNOD HENEBION CENEDLAETHOL CYMRU: COFNODION AROLYGON Y COMISIWN BRENHINOL

NATIONAL MONUMENTS RECORD OF WALES: RECORDS OF ROYAL COMMISSION SURVEYS

Y Cofnod Henebion Cenedlaethol yw cartref nifer fawr o gofnodion ysgrifenedig, graffigol a ffotograffig sy'n ffrwyth gwaith y Comisiwn Brenhinol dros y can mlynedd diwethaf.

The National Monuments Record is the home of the large number of written, graphical and photographic records created by the Royal Commission in the last hundred years.



Ailuniadau: Ty neuadd o ganol yr ardedd ganrl ar bymtheg yn Upper Hem, Forden, Powys. Hawlfraint y Goron: CBHC, NPRN 21504; GTJ 00013.

Reconstruction Drawings: A mid-sixteenth-century hall-house at Upper Hem, Forden, Powys. Crown Copyright: RCAHMW, NPRN 21504; GTJ 00013.



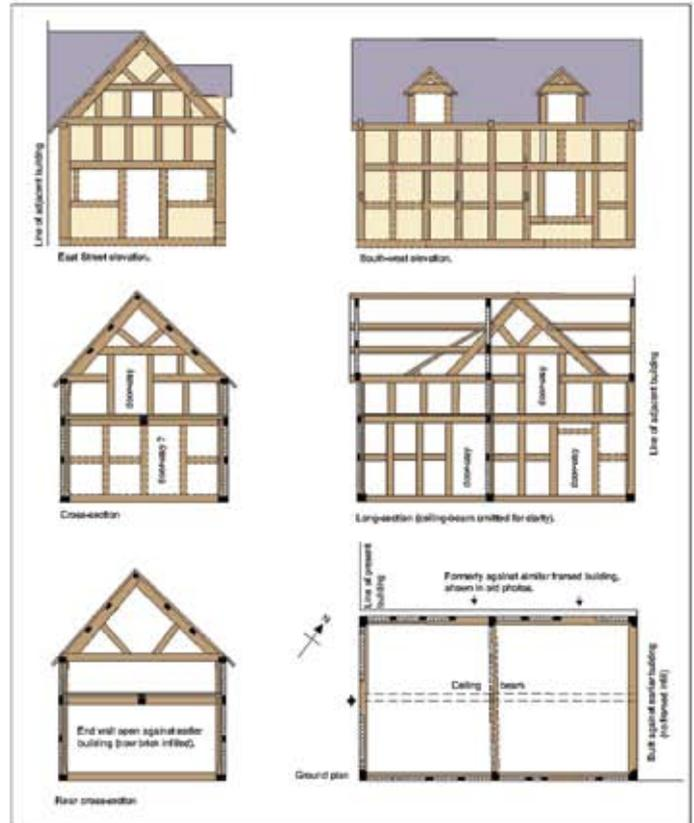
Ffotograffau: Crëwyd y muriau llyn o'r Gwerthredonddi ffigurig tua ddiwedd yr Oesoedd Canol yn Eglwys y Santes Fair, Rhuabon, Wrecsam. Hawlfraint y Goron: CBHC, NPRN 12550; D2006_1930.

Photography: Late-medieval wall painting showing the Acts of Mercy at St Mary's church, Ruabon, Wrexham. Crown Copyright: RCAHMW, NPRN 12550; D2006_1930.



Ffotograffiaeth: Canol Eglwys y Santes Fair, Rhuabon, Wrecsam, Hawlfraint y Goron: CBHC, NPRN 12550; D2007_0285.

Photography: Nave of St Mary's church, Ruabon, Wrexham. Crown Copyright: RCAHMW, NPRN 12550; D2007_0285.



Uniau Mesurddig: Hen Sioe y Gornel, Stryd y Dwyain, Rhwydar, Powys; adeilad ac iddo ffrâm o ffrâm o'r ail ganrl ar bymtheg. Hawlfraint y Goron: CBHC, NPRN 81121; CSRAD04.

Measured Drawings: The Old Corner Shop, East Street, Rhwydar, Powys; seventeenth-century timber-framed building. Crown Copyright: RCAHMW, NPRN 81121; CSRAD04.



Graffigwaith cyfrifiadurol: Tŷphont Ddŵr Pontcysyllte, Hawlfraint y Goron: CBHC, NPRN 34410.

Computer-generated Graphics: Pontcysyllte Aqueduct. Crown Copyright: RCAHMW, NPRN 34410.

COFNOD HENEBION CENEDLAETHOL CYMRU: CASGLIADAU A RODDWYD A CHASGLIADAU ARBENNIG

NATIONAL MONUMENTS RECORD OF WALES: DONATED AND SPECIAL COLLECTIONS

Mae'r Cofnod Henebion Cenedlaethol yn cynnwys amrywiaeth mawr o gofnodion ysgrifenedig, graffigol a ffotograffig sydd wedi'u rhoi iddo gan unigolion, y llywodraeth a chyrrff addysgol a busnesau preifat. Ymhlith ei gasgliadau arbennig mae awyrluniau fertigol a lletraws a mapiau hanesyddol.

The National Monuments Record contains a great variety of written, graphical and photographic records donated to it by individuals, government and educational bodies and private businesses. Its special collections include vertical and oblique aerial photography and historic maps.



Cofnodion Ysgrifenedig a Graffigol:
Ffynsod oes o arsylwi archaeolegol yng Nghymru: tudalen o lyfrau nodiadau R. E. Kay. Hawlfraint y Goron: CBHC, CD2005_606_014.
Written and Graphical Records:
A lifetime of archaeological observations in Wales: a page from R. E. Kay's notebooks. Crown Copyright: RCAHMW, CD2005_606_014.

Awyrluniau Fertigol: Doc Penfro, 2001, Hawlfraint y Goron: Cerbyd pob hawl, Trwydded rhif 100017916 yr Arrolg Cydnaws, OS 01/522/127, 08/08/2001, D02007_610.
Vertical Photography: Penbroke Dock, 2001, Crown Copyright: All rights reserved, Ordnance Survey licence no. 100017916, OS 01/522/127, 08/08/2001, D02007_610.




Ffotograffau Hanesyddol: Cyn-felinydd yn sefyll wrth adleithon yr oghwyn ddiwr yn Melin Ffawd Merfjordd, ger yr Osenkt, Wrecsam, Hawlfraint y Goron: CBHC, NPRN 24879; D02006_0542.
Historic Photography: A former miller standing by the derelict waterwheel at Marked Core Mill, Rossett, Wrexham. Crown Copyright: RCAHMW, NPRN 24879; D02006_0542.



Lluniau Hanesyddol: Tu blaen Great Castle House, Trefynys, a lansiabwyd ym 1921, Hawlfraint y Goron: CBHC, NPRN 36568; D02005_0012.
Historic Drawings: Front elevation of Great Castle House, Monmouth, drawn in 1921. Crown Copyright: RCAHMW, NPRN 36568; D02005_0012.

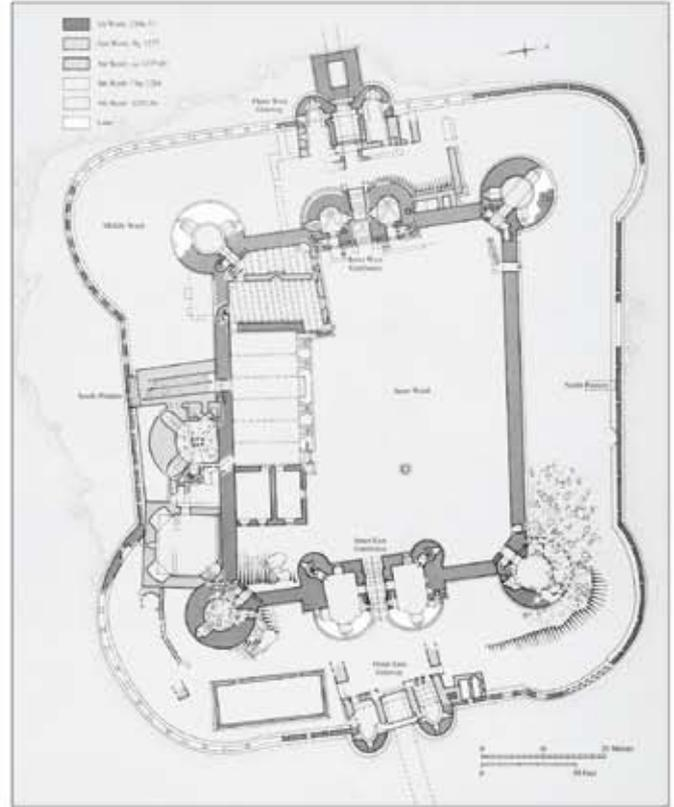
Ffotograffau Hanesyddol: Print ar bapur hufen o ffotograff a dynwyd ym 1855 o Abaty Glyn-y-groes, Llansyffid, Sir Ddiolbych, Hawlfraint y Goron: CBHC, NPRN 95205; D02007_1156.
Historic Photography: A salt paper print of a photograph taken in 1855 of Valle Crucis Abbey, Llansyffid, Denbighshire. Crown Copyright: RCAHMW, NPRN 95205; D02007_1156.



AROLYGU'R TIR GROUND SURVEY

Un o'r ffyrdd gorau o ddechrau deall safle archaeolegol yw gwneud arolwg topograffig manwl ohono. Bob blwyddyn, bydd y Comisiwn Brenhinol yn gwneud arolygon o safleoedd sydd dan fygythiad neu o bwys cenedlaethol.

One of the best ways to begin to understand an archaeological site is to make a detailed topographic survey of it. Annually the Royal Commission carries out surveys of sites under threat or of national importance.



Cynllun sy'n fflwynu arolwg â chaisllys a theodoliti ar ystyr Inventory Morgannwg o lawr y castell a gedyd yng Nghaerfili tua diwedd y drydedd ganrif ar ddeg. Hawlfraint y Goron: CBHC, NPRN 94497; D2005_0008.
Ground plan of the late-thirteenth-century castle at Caerphilly, produced by chain and theodolite survey for the Morgannwg Inventory. Crown Copyright: RCAHMW, NPRN 94497; D2005_0008.

Yma, defnyddir offeryn arolygu System Lloeli Fyd-Eang ar hynghaer o'r Oes Haearn. Hawlfraint y Goron: CBHC.
Global Positioning System surveying equipment being used on an Iron Age hillfort. Crown Copyright: RCAHMW.

Mae awyrluniau'n ffordd rymus o ddogfennu tirweddau Cymru o'r cynnod cynhanesyddol hyd heddiw. Bob blwyddyn, daw archaeolegydd awyr y Comisiwn Brenhinol o hyd i safleoedd sydd wedi hen ddiilfannu, gan gynnig persbectifau newydd ar henebion hysbys ac ar adeiladau ein hardaloedd trefol a gwledig.

Aerial photography is a powerful way to document the landscapes of Wales from prehistory to the present. Every year the Royal Commission's aerial archaeologist discovers long-hidden sites and provides new perspectives on known monuments and the buildings of our towns and countryside.



Ōf enydau cymhlyg o domeni claddu o'r Oes Efydd y cafwyd hyd i'w silio'n amgryf ym Mhen-y-wal, Gogledd Ceredigion. Hawlfraint y Goron: CBHC, NPRN 404647; AP_2006_3785.
Cropmarks of an unsuspected complex of Bronze Age burial mounds at Pen-y-wal, Gogledd Ceredigion. Crown Copyright: RCAHMW, NPRN 404647; AP_2006_3785.



Ty gwydr Gardd Fotaneg Genedlaethol Cymru adeig ei grŵp ym 1998. Hawlfraint y Goron: CBHC, NPRN 307111; D2007_0182.

The glasshouse of the National Botanic Garden of Wales under construction in 1998. Crown Copyright: RCAHMW, NPRN 307111; D2007_0182.

RHAGLENNI AROLYGU SURVEY PROGRAMMES

Mae rhaglenni arolygu y Comisiwn Brenhinol yn ymdrin â themâu o ddiddordeb cenedlaethol neu ranbarthol ym myd archaeoleg a hanes pensaernïol a diwydiannol heddiw. Yn ogystal, mae gan y Comisiwn Brenhinol uned sy'n arolygu adeiladau pwysig y bygythir eu dymchwel neu eu newid yn sylweddol.

The Royal Commission's survey programmes deal with themes of national or regional interest in current archaeology and architectural and industrial history. The Royal Commission also maintains a unit to survey significant buildings threatened with demolition or substantial alteration.



Archaeoleg Ddiwydiannol: Tŷffwrdd Ddwr Pontcysyllte, Llangollen Wrosg, Wrecsam, a agorwyd yn 1805. Hawlfraint y Goron: CBHC, NPRN 34410; DS2005_007_084.
Industrial Archaeology: Pontcysyllte Aqueduct, Llangollen Rural, Wrexham, opened in 1805. Crown Copyright: RCAHMW, NPRN 34410; DS2005_007_084.



Pensaernïaeth Ffodrwl: Cwmeilath, tŷ hir dwystraw a godwyd wedi Oeswrdd Carnol, ynghyd â bese, yn Llansarham, Sir Gaerfyrddin. Hawlfraint y Goron: CBHC, NPRN 17266; DU2006_0816.
Venacular Architecture: Cwmeilath, a post-medieval, two-storey longhouse and attached cattle house in Llansarham, Carmarthenshire. Crown Copyright: RCAHMW, NPRN 17266; DU2006_0816.



Archaeoleg Ddiwydiannol: Gwneud iâ yn y Plati ll. Abernauddieklass, Sir Benfro. Hawlfraint y Goron: CBHC, NPRN 33352; DU2005_0208.
Industrial Archaeology: Ice-making at the Ice Factory, Millford Haven, Pembrokeshire. Crown Copyright: RCAHMW, NPRN 33352; DU2005_0208.



Adeiladau dan Fygythiad: Adeiladion Ffermy Ôl ganoloesol Court Farm, Cefn Sidan, Sir Gaerfyrddin. Hawlfraint y Goron: CBHC, NPRN 17245; DU2006_1246.
Threatened Buildings: The post-medieval Court farmhouse, Cefn Sidan, Carmarthenshire, in ruins. Crown Copyright: RCAHMW, NPRN 17245; DU2006_1246.



Menter Archaeoleg yr Uchelrwydd: rhais o fwrn cy Oes Efyddl, Saith Maen, Tawe-uchaf, Powys. Hawlfraint y Goron: CBHC, NPRN 84328; DU2006_1715.
The Uplands Archaeology Initiative: Bronze Age stone row, Saith Maen, Tawe-uchaf, Powys. Crown Copyright: RCAHMW, NPRN 84328; DU2006_1715.

ESTYN-ALLAN OUTREACH

Coflein yw cronfa ddata ar-lein Cofnod Henebion Cenedlaethol Cymru, ac mae modd i bawb gyrchu ei holl gynnwys yn rhad ac am ddim. Mae'r Comisiwn Brenhinol wedi defnyddio Cynorthwydd Digidol Personol i ddatblygu cymhwysiad mapio cyfrifiadurol a symudol sy'n fodd i ddefnyddwyr gyrchu amrywiaeth o gyfryngau digidol i gael gwybodaeth am y lleoliadau y maent yn ymweld â hwy.

Bydd staff y Comisiwn Brenhinol yn teithio ledled Cymru i roi cyflwyniadau a chyngor.

Gall y Llyfrgell a'r Gwasanaeth Ymholiadau ymdrin ag ymholiadau drwy'r post, dros y ffôn neu'n electronig, ac mae croeso i bawb ymweld, yn unigol neu mewn grwpiau, â'i swyddfa yn Aberystwyth.

Coflein is the free online database of the National Monuments Record of Wales, making its holdings accessible to all. The Royal Commission has developed a mobile computer mapping application using a Personal Digital Assistant (PDA) which gives visitors access to a variety of digital media about the locations they are visiting.

Royal Commission staff travel all over Wales to make presentations and give advice.

The Library and Enquiries Service can deal with enquiries by mail, telephone or electronically, and visitors are welcome at its office in Aberystwyth, individually or in groups.



Dimy ddefnyddio Cynorthwydd, cewch fynd yn yst at wybodaeth am eiddau henebion.
Using the PDA gives you instant access to heritage information.




Toby Driver, archaeolegydd awyrt, yn atrol cyflwyniad yn y Sioe Ffresiool Cymru.
Toby Driver, aerial archaeologist, gives a presentation at the Royal Welsh Show.



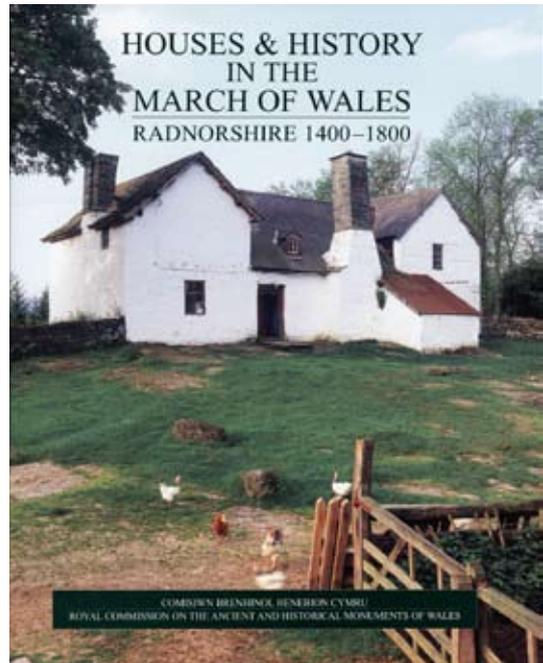
Dangos awyrluniau o'r casgliadau i ymwelwyr 30 Llyfrgell a'r Ystafell Chwilio yn Aberystwyth.
Visitors to the Library and Search Rooms at Aberystwyth are shown aerial photographs from the collections.

CYHOEDDRADAU CYFREDOL


CURRENT PUBLICATIONS




Pembrokeshire
Historic Landscapes from the Air
 Clawr caled / Hardback, ISBN: 978-1-871184-334
 Clawr meddal / Paperback, ISBN: 978-1-871184-34-1



Houses & History in the March of Wales
Radnorshire 1400 - 1800
 Clawr caled / Hardback
 ISBN: 1-871184-23-1



Pontcysyllte Aqueduct & Canal
 Nomination as a world heritage site
 Clawr meddal / Paperback
 ISBN: 978-1-871184-31-0




Copperopolis
 Landscapes of the Early Industrial
 Period in Swansea
 Clawr meddal / Paperback
 ISBN: 978-1-871184-32-7




Bryngaer Pen Dinas Hill-Fort
 A Prehistoric Fortress at Aberystwyth
 Clawr meddal / Paperback
 ISBN: 1-871184-24-X



Hanes Wrth Law
History in Your Hands
 Clawr meddal / Paperback
 ISBN: 978-1-871184-30-3



Guns across the Severn
 The Victorian Fortifications Of Glamorgan
 Clawr meddal / Paperback
 ISBN: 1-871184-25-8



The Archaeology
of the Welsh Uplands
 Clawr meddal / Paperback
 ISBN: 1-871184-26-6

Trysorau Cudd

Darganfod Treftadaeth Cymru

Golygwyd gan Peter Wakelin a Ralph A. Griffiths

Clawr Caled

Ffeithiol

Dyddiad cyhoeddi: Tachwedd 2008

ISBN: 978-1-871184-36-5 (yr argraffiad Cymraeg)

ISBN: 978-1-871184-35-8 (yr argraffiad Saesneg)

Pris: £24.95

Yn *Trysorau Cudd* dangosir sut y mae treftadaeth Cymru wedi'i hailddarganfod a'i hail-ddehongli yn ystod canrif o ymchwil. Ceir ynddo gant o draethodau ac amryw byd o luniau, ynghyd â rhagymadrodd cryno i bob cyfnod, a'r cyfan yn darlunio safleoedd, adeiladau a henebion sy'n cyfleu hanes Cymru o gyfnod cynhanes hyd heddiw. Bydd y llyfr hardd hwn yn gydymaith gwybodus i bawb sy'n ymddiddori ym mywyd a threftadaeth Cymru, boed hwy'n byw yng Nghymru, yn ymweld â hi neu'n ei hedmygu o bell.

Yn fuan ar ôl cyhoeddi *Trysorau Cudd*, fe ddarlledir ar BBC2 Cymru, o fis Tachwedd 2008 ymlaen, gyfres deledu mewn pum rhan gan y BBC o dan y teitl *Hidden Histories*. Bydd hi'n dilyn arbenigwyr y Comisiwn Brenhinol wrth iddynt ddadlennu dehongliadau newydd o dreftadaeth Cymru.

- 328 o dudalennau, lliw llawn
- 100 o brif ddelweddau gwyb
- Dros 300 o ddelweddau atodol
- Ysgrifau deongliadol a chyflwyniadau i gyfnodau gan rai sy'n awdurdodau yn eu maes
- Rhagair gan Huw Edwards
- Darllen pellach

Hidden Histories

Discovering the Heritage of Wales

Edited by Peter Wakelin and Ralph A. Griffiths

Hardback

Non-fiction

Publication date: November 2008

ISBN: 978-1-871184-36-5 (Welsh language edition)


ISBN: 978-1-871184-35-8 (English language edition)

Price: £24.95

Hidden Histories shows how the heritage of Wales has been rediscovered and understood during a century of investigation. One hundred picture essays, supported by concise introductions to each era, illustrate sites, buildings and monuments that reflect the story of Wales from prehistory to the present. This beautiful book will be an informative companion for anyone interested in the life and heritage of Wales, whether living in Wales, visiting it or admiring it from afar.

Hidden Histories is accompanied by a five-part BBC television series of the same title, following the experts of the Royal Commission as they reveal new interpretations of the heritage of Wales, to be broadcast on BBC2 Wales from November 2008.

- 328 pages, full colour
- 100 superb main images
- Over 300 supporting images
- Interpretive essays and period introductions by authorities in their fields
- Foreword by Huw Edwards
- Further reading



Llyfr Clawr Caled â Llu o Luniau

Ffurf Lenyddol: ffeithiol

Hyd: 328 tudalen

Dydd.Cyhoeddi: Tachwedd 2008

ISBN: 978-1-871184-36-5

£24.95 Cludiant am ddim

Lavishly Illustrated Hardback

Genre: non-fiction

Extent: 328 pages

Pub Date: Nov 2008

ISBN: 978-1-871184-35-8

£24.95 Free post and packaging



Comisiwn Brenhinol Henebion Cymru

Royal Commission on the Ancient and Historical Monuments of Wales

Plas Crug, Aberystwyth, Cymru/Wales, SY23 1NJ

Ffôn / Telephone: 01970 621200

Ffacs / Fax: 01970 627701

e-bost: chcc.cymru@cbhc.gov.uk

e-mail: nmrw.wales@rcahmw.gov.uk

Gwefan: www.cbhc.gov.uk

Website: www.rcahmw.gov.uk

Noddir gan
Lywodraeth Cynulliad Cymru
Sponsored by
Welsh Assembly Government

